# GSM BASED VEHICULAR TRACKING AND MONITERING LEVEL OF FUEL OF BUS

C.Dinesh1, P.Dass 2

UG Student 1. Assistant Professor 2

<sup>1,2</sup> Department of ECE, Institute of Saveeth a School of Engineering, SIMATS

<sup>1</sup>Chamarthidinesh16@saveetha.com, <sup>2</sup>dass@saveetha.com

### **ABSTRACT**

India being highly populated country in the world most of the countries population depend upon the public transport such as bus ,train etc. .The dependency upon on the bus is increasing day by day due to increase in fuel price and increase in cost of transportation individually .Also due to the individual transport there is increase in the carbon ,nitrogen, sulphur emissions so there need do depend upon the public transport. With greater dependency there should be greater reliability. So the public transport should be made more reliable and accountable on parameters such as fuel speed location coordinates etc. This project aim is to give correct location of the bus such that passengers can plan according to it hence it increases the reliability and also fuel monitoring for the owner so that there is he can effectively plan the journey without any hurdles. This project also reminds the owner if the driver crosses the speed limit in order to avoid the accidents.

KEYWORDS: BUS, GSM, VEHICULAR TRACKING, FUIL.

Article Received: 10 August 2020, Revised: 25 October 2020, Accepted: 18 November 2020

### INTRODUCTION

The to hold tight for quite some time without understanding whilst the car will show up, the adventures, cant find out the hour of look of the express vehicle at the particular purpose even at their houses and plan their excursion in like way. The proposed system presents the automobile appearance time want and gas online checking shape that deliver the unique appearance time and shipping view to the wayfarers, and offers delivery watching, plan the heads and gas online checking to the auto association owner. Fuel degree attestation circuit selects the gas degree from the gas online check which is open inside the entirety of the vehicles the present circumstance of the car changed into gained via the global position system (GPS)recipient. The Arduino aggregates the data from the gas online sensor, GPS and speed sensor sends it to the server at the bottom station utilizing GSM. The records at the server side is overseen in a data base desk with proposed and may be recovered as sport plans for a position exploring at thee guide. A site web page is made utilizing ASPMVC internet structure visible a studio2013 with sung google map with recuperation and show up on course subtleties. A painting area GUI is prepared using ASPMVC works a region release

To draw within the proprietor to see the gas level and the current in the quarter of the vehicles in the guide.

ISSN: 00333077

# **EQUPIMENT REQURID:**

- 1. ARDUINO CONTROLLER
- 2. ZIGBEE MODULE (2)
- 3. GPS
- 4. GSM MODEM
- 5. LCD
- 6. ULTRASONIC SENSOR
- 7. MOTOR DRIVER
- 8. DC MOTOR

# ARDUINO UNO CONTROLER

Arduino is an open-supply contraption type out reliant on easy-to-use hardware and programing. Arduino sheets can get inputs-light on a sensor, a finger on a catch, or a twitter message —and exchange it into a yield — inciting a motor ,turning on a LED, appropriating some thing on the web. You can manage your board via sending numerous creating a beeline for the micro controller on the board.



Fig 1 arduinounocontroler

# **ZIGBEE MODULE(2)**

The nRF24L01+ is a solitary chip 2.4GHz handset with an implanted baseband show motor (Enhanced Shock Burst<sup>TM</sup>), legitimate for ultra-low force remote applications. The nRF24L01+ is normal for development in the general ISM rehash band at 2.400 - 2.4835GHz. The presented baseband show motor (Enhanced Shock Burst<sup>TM</sup>) depends upon

bunch correspondence and supports different modes from manual development to bleeding-edge self-administering show activity. Inside FIFOs guarantee a smooth information stream between the radio front end and the framework's MCU. Improved Shock-Burst<sup>TM</sup> diminishes framework costs by managing all the snappy affiliation layer works out.

ISSN: 00333077




Fig 2 Zigbee module

# **GPS**

GPS or Global Positioning System is a satellite course shape that clothing region and time records in all cools to the client. GPS is applied for guides in planes, vessels, vehicles, the arena over.

and vans moreover. The framework gives critical capacities to military and non-military staff clients around the GPS offers unending ceaseless, third-dimensional arranging, route and timing



Fig 3 GSM

## **GSM MODEM**

An overall gadget for adaptable correspondence

(GSM) is a very identified standard for reducing edge cell corr espondence. GSM is the name of

www.psychologyandeducation.net

an enterprise percent evolved in 1982 to make an regular European wireless general that might element factors of hobby for a dish European convenient cellular radio structure running at 900 MHz It is surveyed that numerous countries out of doors of Europe will join the GSM affiliation.

ISSN: 00333077



Fig 4 GSM modem

## **LCD**

A 16x2 LCD deciphers it may show 16 characters for each line and there are 2 such lines. As of now, the character shows up in a 5x7 pixel shape. This LCD has registers, unequivocally, Command and Data.

The path register stores the mentioning policies given to the LCD. A heading is a bearing given to LCD to do a

predefined venture like introducing it, clearing its screen, placing the cursor position, controlling display, and so on. The data register shops the data to expose up on the LCD. The records is the ASCII estimation of the person to appear on the LCD. Snap to turn out to be more acquainted with the internal structure of an LCD.

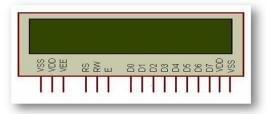


Fig 5 LCD

# **ULTRASONIC SENSOR**

The HC-SR04 ultrasonic sensor makes use of sonar to finish detachment to an editorial as bats do. It offers incredible non-contact increase ID with high precision and strong readings in an easy-to-use pack. It comes combination with ultrasonic transmitter and gatherer modules. as the name well-

# known

shows measure detachment by using ultrasonic waves .The sensor head releases ultrasonic waves and receives the wave pondered from the goal. Ultrasonic critiques the partition through the target by way of assessing time amongst outpouring and social events.



Fig 6 Ultrasonic sensor

## **MOTOR DRIVER**

Standard DC gear head engines need present day above 250mA. There are many made circuits like ATmega16 Microcontroller, 555 tickers IC. Regardless, the IC

74 strategy can't deliver this volume of contempora ry. Precisely when the engine is related to the o/p of the above ICs by at that point, they'll hurt. To beat this issue, an engine control circuit is required, that could go about as a structure between the above engines and ICs (recommended circuits). There are

www.psychologyandeducation.net

ISSN: 00333077

different processes for making an H to interface engine control circuit, for

example, utilizing transistor, moves and using L293 D/L298.

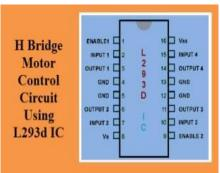


Fig 7 Motor driver

## DC MOTOR

Practically every mechanical development that we see around us is developed with the aid of an electric powered motor. Electric machines are a gadget for converting over imperativeness. Motors take electric essentialness and bring mechanical imperativeness.

Electric vehicles are utilized to control a few instruments we use in everyday normal presence.
Electric vehicles are widely assembled into two precise classes: Direct Current (DC) motor and Alternating Current (AC) motor. Right now, I will have a look at the DC motor and its working. Moreover how an equipment DC motors capacities.

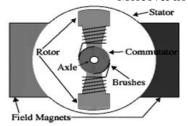
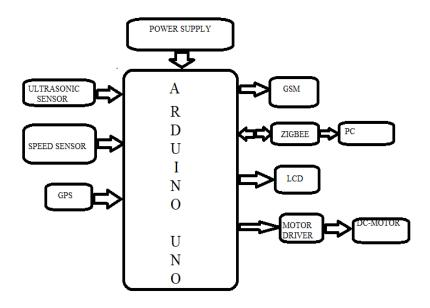


Fig 8 block diagram of DC motor

## **BLOCK DIAGRAM:**

Fig 9 block diagram of GSM based vehicular tracking and monitoring level of fuel of bus



## **WORKING:**

The bus arrival time is depending on the source or destination by the user.Itintracts between the componets on the bus which consists of Arduino, GPS, GSM, Fuel sensor and speed sensor. The gps receive the signal information from satellites sends the message to the arduino. Where fuel and speed sensor measure the speed and fuel level to the arduino which collets the data and sends the information to the server through GSM. The device server in bus sends the message to pc in central station(server).It consists of speed,location, of the bus and fuel level. Pc stores the message in database to view it in screen application. The gsm module in server side used to recive information in the bus and save in database. The data at buses, drivers, stations and routes are saved in

database it is an optionalto delete, update and new information. The data is saved to the server and then it can access the information through web site, internet. After that each and every bus that require rout and time ,it will take to reach the user stationwill display by mapping the bus location(shows the bus location on map). It brings the most safety culture in world.

# **FUTURE SCOPE:**

Future work for this venture might execute a model considering the instance of the timberland Iframe within the Atlas Mountain as an method to test the attainability and specialized troubles that would be searched for our plan.

## RESULT AND DESCUSSION:




FIG 10 GSM based vehicular tracking and monitoring level of fuel of bus machine.

### **CONCLUSION:**

Although it takes much time to implement this type of system. This project offers a sharp structure of following and checking the vehicles which urge the vehicle associations to give a high gauge of organization. wherearrangement can give the zone of the vehicles of the organization with a mix-up under 10m under moderate speed and clear condition and the structure give the exact appearance time of the vehicle and give the region of the vehicle in Google map for both customer and administrator.

# **REFERENCE:**

- [1] S.Kotadia, "RFID based following framework", International Research Journal of Engineering and Technology (IRJET), Volume: 02 Issue: 06 Sep-2016.
- [2] S. Charge, M.Chhaya, G. Chheda, and J.Deshpande, "Constant transport checking framework utilizing GPS," An International Journal of Engineering Science and Technology,3 June 2012.
- [3] M. Manikya Kumar, K. Rajesekhar, K. Pavani,"Structure of dependably upgraded transport transportation framework utilizing GSM and Zigbee," International Journal of Research in Computer and Communication Technology. 12 December 2013.
- [4] M. Kumbhar1 and Meghana," Real-Time Web-Based Bus Tracking System", International Research Journal of Engineering and Technology (IRJET)Volume: 03 Feb-2016.
- [5] Ravi and Rohitaksha, "An Innovative

Navigation System utilizing Android", European Journal of Advances in Engineering and Technology, 2015.

[6] Kainka, F. D.

Approach for City Bus Location with Route

- [6] Kainka, F. D. Franzis,"StarterpaketArduinoMega 2560". Haar: FranzisVerlag. December 2013.
- [7] J.- S. Yang," Travel time expectation utilizing the GPS test vehicle and Kalman separating systems", In American Control Conference, Portland, Oregon,USA, 2005.
- [8] M. Chen M, X.B. Liu, and J.X.Xia," A powerful transport appearance time expectation model dependent on APC information". PC Aided Civil and Infrastructure Engineering, 2004.
- [9] Y. Ramakrishna, P. Ramakrishna, and R.Sivanandan, "Transport Travel Time Prediction Using GPS Data", Proceedings Map India, 2006.
- [10] R.H. Jeong, "The Prediction of Bus Arrival time Using Automatic Vehicle Location Systems Data", A Ph.D. Paper at Texas A&M University, 2004.